# FINAL PLAT

# LAWLER RE-SUBDIVISION OF PEONY PLACE

**BASIS OF BEARING** 

THE BASIS OF BEARINGS IS THE ILLINOIS STATE PLANE SYSTEM — EAST ZONE

**PARCEL IDENTIFICATION NUMBER** 

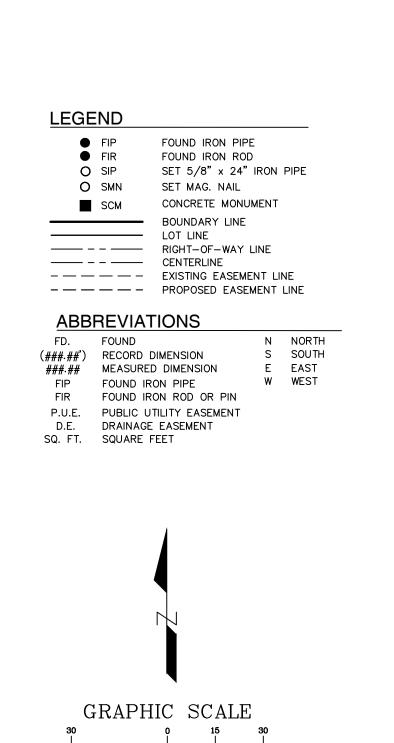
LOT 1: 27-09-211-024-0000 LOT 2: 27-09-211-025-0000

LOT 1: UNKNOWN LOT 2: UNKNOWN

SITE DATA

**CURRENT ADDRESSES** 

GROSS AREA: 18,750 SQUARE FEET



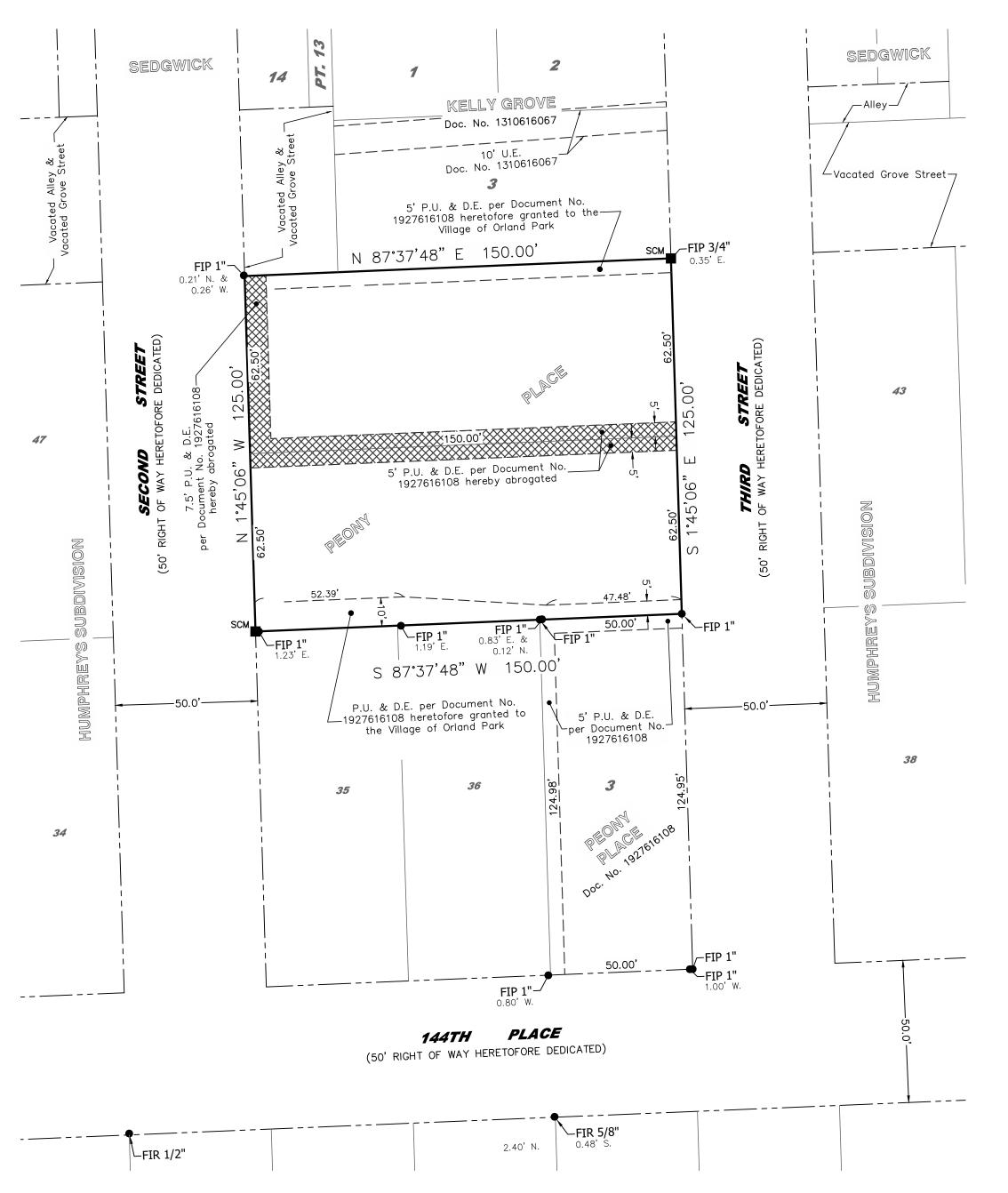
#### **ZONING INFORMATION** CURRENT ZONING: OOH (OLD ORLAND HISTORIC DISTRICT) 25' MINIMUM, ADD 10' FOR CORNER LOT WIDTH: LOTS TO A MAXIMUM OF 50' BUILDING HEIGHT:

1 inch = 30 ft.

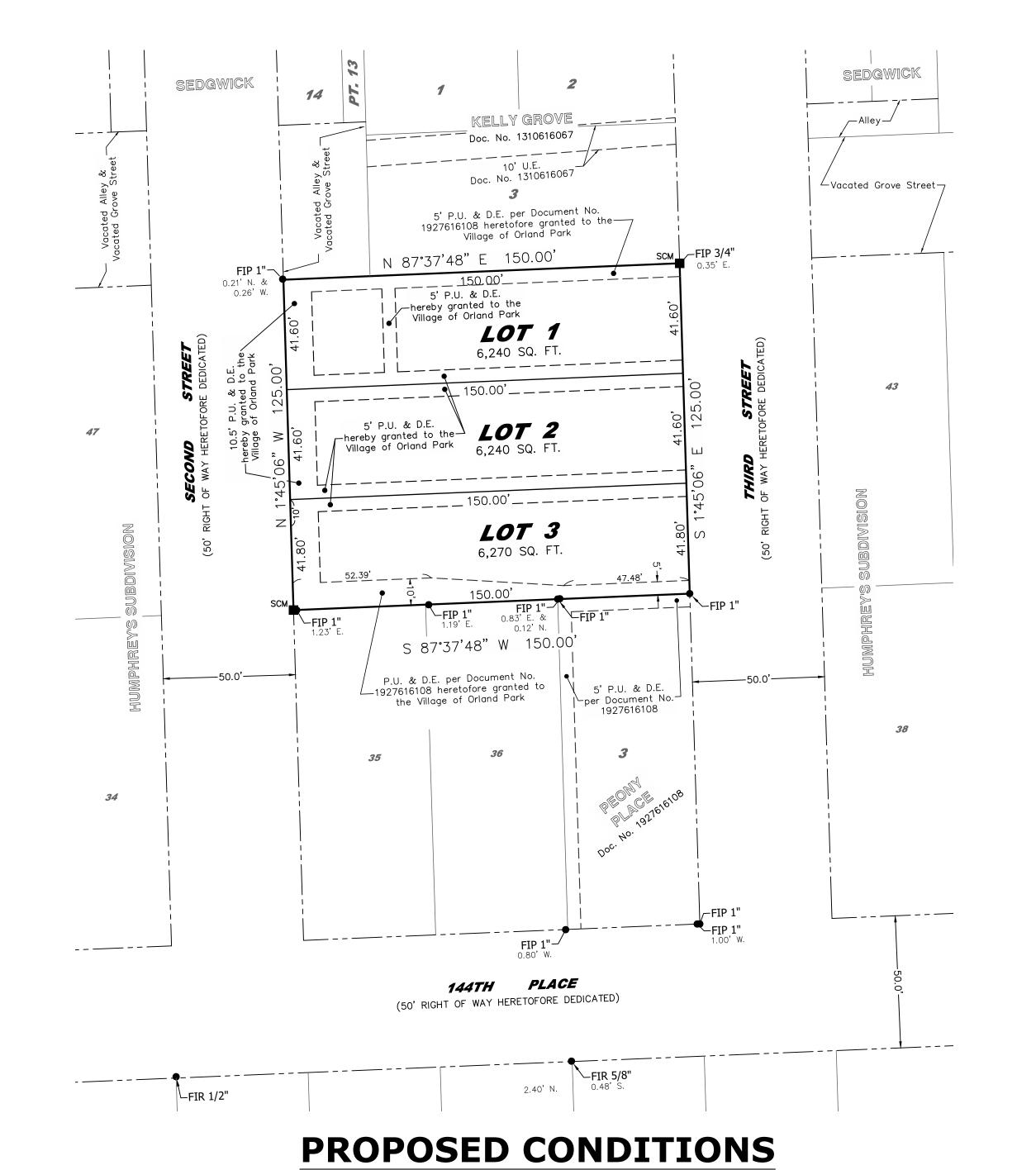
SETBACKS: FRONT: 5' (MIN.), 15' (MAX.) CORNER SIDE: 10' MIN. AND NO MAX. 30' MIN. AND NO MAX.

#### GENERAL NOTES

- 2. All easements are hereby granted to the Village of Orland Park.
- 3. All distances are in feet and decimal parts thereof.
- -. The village reserves the right to maintain the drainage patterns and integrity of the easements as part of this project. no obstructions of any kind shall be placed during or after construction is complete with these easements and the village reserves the right to remove any obstructions, plantings, or rectify any unapproved elevation changes at the expense of the property owner.



**EXISTING CONDITIONS** 



nd AVENUE DEVELOPMENT 14439 1ST AVENUE ORLAND PARK, IL 60462



Project No.: 18-0054 Scale: 1"=30' Field Date: 08-02-202 Design By: SJL Drawn By: SJL

Checked By: SDS

STATE OF ILLINOIS	)
	) SS
COUNTY OF COOK	)

Orland Park, Illinois 60462

described in the attached plat and has caused the same to be surveyed and platted as shown by the plat for uses and purposes as indicated therein, and does hereby acknowledge and adopt the same under the style and title thereon indicated. Furthermore, pursuant to Section 1.005 of the Plat Act, 765 ILCS 205, this document shall serve as the School District Statement and to the best of the Owner's knowledge, the tract of land legally described hereon lies within the following school districts:

Elementary: # <u>135</u>	High Sch	ool: # <u>230</u>	
Dated at	_, Illinois, this	day of	, A.D., 20
Owner/Manager		Owner/Manager	
2nd Avenue Development, 14439 1st Avenue	LLC		

JWWEB'S	NOTARY	PHRI	CCERT	TEICATE

OV	VNER'S NOTARY	PUBLIC CERTIFI	CATE
STATE OF ILLINOIS )			
STATE OF ILLINOIS ) ) SS COUNTY OF COOK )			
l,, a	notary public in and	d for the said county	and state aforesaid, do hereby
certify that	the same person(s) ppeared before me t said instruments as	whose name(s) are su this day in person and	bscribed to the foregoing acknowledged that he (she)
Given under my hand and notor	rial seal this	day of	, A.D., 20
Notary Public			

#### VILLAGE BOARD CERTIFICATE

STATE OF ILLINOIS )	
STATE OF ILLINOIS ) ) SS COUNTY OF COOK )	
Approved by the President and the Board of Truste	ees of the Village of Orland Park, Illinois on this
, day of, A.D., 20_	,
Village President	Attest: Village Clerk

CERTIFICATE AS TO SPECIAL ASSESSMENTS STATE OF ILLINOIS )
STATE OF ILLINOIS ) ) SS COUNTY OF COOK )
I,, Village Treasurer of the Village of Orland Park, do hereby certify the there are no delinquent or unpaid current or forfeited special assessments or any deferred installm thereof that have been apportioned against the tract of land included in the plat.
Dated at Orland Park, Cook County, Illinois, this day of, A.D., 20

#### SURFACE WATER STATEMENT

To the best of our knowledge and belief, the drainage of surface waters will not be changed by the construction of this subdivision or any part thereof, or, if such surface water drainage will be changed, reasonable provision has been made for collection and diversion of such surface waters into public areas, or drains which the owner has a right to use, and that such surface waters will be planned for in accordance with generally accepted engineering practices so as to reduce the likelihood of damage to the adjoining property because of the construction of this subdivision.

 Owner	Professional Engineer	SCOTT D.
Printed Name	<u>Scott Schreiner</u> Printed Name	SCHREINER  . 062-049702
		OF ILL

Submitted by:

Village Treasurer

Village of Orland Park 14700 Ravinia Avenue Orland Park, Illinois 60462 Return the original Mylar to:

Village of Orland Park

14700 Ravinia Avenue

Orland Park, Illinois 60462

Send all future tax bills to:

2nd Avenue Development, LLC 14439 1st Avenue Orland Park. Illinois 60462

### FINAL PLAT

## LAWLER RE-SUBDIVISION OF PEONY PLACE

BEING A RESUBDIVISION OF LOTS 1 AND 2 IN THE FINAL PLAT OF PEONY PLACE, A SUBDIVISION OF LOTS THIRTY-SEVEN (37), FORTY-FOUR (44), FORTY-FIVE (45) AND FORTY-SIX (46) IN HUMPHREY'S SUBDIVISION OF THE NORTH FOUR HUNDRED AND FIFTY-FIVE (455) FEET OF THE NORTH THIRTY (30) ACRES OF THE SOUTH SIXTY (60) ACRES OF THE WEST HALF OF THE NORTHEAST QUARTER (W. 1/2 OF NE. 1/4) OF SECTION NINE (9), TOWNSHIP THIRTY-SIX (36) NORTH, RANGE TWELVE (12), EAST OF THE THIRD (3RD) PRINCIPAL MERIDIAN, LYING EAST OF THE WABASH, ST. LOUIS & PACIFIC RAILROAD, IN COOK COUNTY, ILLINOIS.

EASEMENT PROVISIONS

An easement for serving the subdivision and other property with electric and communication service is hereby reserved for and granted to

Commonwealth Edison Company

and
SBC — Ameritech Illinois a.k.a. Illinois Bell Telephone Company, Grantees,

their respective licensees, successors, and assigns, jointly and severally, to construct, operate, repair, maintain, modify, reconstruct, replace, supplement, relocate and remove, from time to time, poles, guys, anchors, wires, cables, conduits, manholes, transformers, pedestals, equipment cabinets or other facilities used in connection with overhead and underground transmission and distribution of electricity, communications, sounds and signals in, over, under, across, along and upon the surface of the property shown within the dashed or dotted lines (or similar designation) on the plat and marked "Easement", "Utility Easement", "Public Utility Easement", "P.U.E" (or similar designation), the property designated in the Declaration of Condominium and/or on this plat as "Common Elements", and the property designated on the plat as "common area or areas", and the property designated on the plat for streets and alleys, whether public or private, together with the rights to install required service connections over or under the surface of each lot and common area or areas to serve improvements thereon, or on adjacent lots, and common area or areas, the right to cut, trim or remove trees, bushes, roots and saplings and to clear obstructions from the surface and subsurface as may be reasonably required incident to the rights herein given, and the right to enter upon the subdivided property for all such purposes. Obstructions shall not be placed over Grantees' facilities or in, upon or over the property within the dashed or dotted lines (or similar designation) marked "Easement", "Utility Easement", "Public Utility Easement", "P.U.E" (or similar designation) without the prior written consent of Grantees. After installation of any such facilities, the grade of the subdivided property shall not be altered in a manner so as to interfere with the proper operation and maintenance thereof.

The term "Common Elements" shall have the meaning set forth for such term in the "Condominium Property Act", Chapter 765 ILCS 605/2, as amended from time

The term "common area or areas" is defined as a lot, parcel or area of real property, the beneficial use and enjoyment of which is reserved in whole or as an appurtenance to the separately owned lots, parcels or areas within the planned development, even though such be otherwise designated on the plat by terms such as "outlots", "common elements", "open space", "open area", "common ground", "parking" and "common area". The term "common area or areas", and "Common Elements" include real property surfaced with interior driveways and walkways, but excludes real property physically occupied by a building, Service Business District or structures such as a pool, retention pond or mechanical equipment. Relocation of facilities will be done by Grantees at cost of the Grantor/Lot Owner, upon written request.

#### PUBLIC UTILITY EASEMENT PROVISIONS

Easements are hereby reserved for and granted to the Village of Orland Park, Illinois and to those public utility companies operating under franchise from the Village of Orland Park, including, but not limited to, Comed, Ameritech, NiCor, Comcast and their respective successors and assigns, over all of the areas marked "Public Utilities" & Drainage Easements" or (P.U. & D.E.) on the plat for the perpetual right, privilege and authority to construct, reconstruct, repair, inspect, maintain and operate various utility transmission and distribution systems, community antenna television systems and including storm and/or sanitary sewers, together with any and all necessary manholes, catch basins, connections, appliances and other structures and appurtenances as may be deemed necessary by said village, over, upon, along, under and through said indicated easements, together with right of access across the property for necessary personnel and equipment to do any of the above work.

The right is also granted to cut down, trim or remove any trees, shrubs or other plants on the easements that interfere with the operation of the sewers or other

No permanent buildings or obstructions shall be placed on said easements without prior written consent of grantees, but same may be used for gardens, shrubs, landscaping and other purposes that do not then or later interfere with the aforesaid uses or rights. after installations of such facilities.

Where an easement is used both for sewers and other utilities, the other utility installation shall be subject to the ordinances of the Village of Orland Park.

Easements are hereby reserved for and granted to the Village of Orland Park and other governmental authorities having jurisdiction of the land subdivided hereby, over the entire easement area for ingress, egress and the performance of municipal and other governmental services, including water, storm and sanitary sewer service and

All storm sewer located on any of the lots shall be private. The storm sewer shall be owned and maintained by the homeowners on which the utilities reside unless a Home Owners Association is established. If an HOA is established, the HOA shall maintain ownership and maintenance rights. . Adjacent lots to the storm sewer are also hereby granted rights to the storm sewer system, inlets, catch basins, manholes and piping, and in no way shall the any other property owner deprive access to the storm sewer system by blocking flows, disconnecting the system from use by the adjoining property, or any other means that would prevent the flow of storm

#### NI-COR EASEMENT PROVISIONS

An easement is hereby reserved for and granted to NICOR GAS COMPANY OF ILLINOIS, its successors and assigns, in all platted "easement" areas, streets, alleys, other public ways and places shown on this plat, said easement to be for the installation, maintenance, relocation, renewal and removal of gas mains and appurtenances for the purpose of serving all areas shown on this plat as well as other property, whether or not contiguous thereto. No buildings or other structures shall be constructed or erected in any such "easement" areas, streets, alleys, or other public ways or places nor shall any other use be made thereof which will interfere with the easements reserved and granted hereby.

RESERVED FOR: COOK COUNTY RECORDER

COOK COUNTY CLERK STAMP

COOK COUNTY CLERK SPECIAL ASSESSMENTS STAMP

SURVEYOR'S CERTIFICATE

STATE OF ILLINOIS COUNTY OF WILL

This is to certify that I, Steven J. Laub, an Illinois Professional Land Surveyor, No. 035-003160, have surveyed and subdivided the following described

Lots 1 and 2 in The Final Plat of Peony Place, being a Subdivision of Lots Thirty—Seven (37), Forty—Four (44), Forty—Five (45) and Forty—Six (46) in Humphrey's Subdivision of the north four hundred and fifty—five (455) feet of the north thirty (30) acres of the south sixty (60) acres of the West Half of the Northeast Quarter (W. 1/2 of NE. 1/4) of Section Nine (9), Township Thirty—Six (36) North, Range Twelve (12), East of the Third (3rd) Principal Meridian, lying east of the Wabash, St. Louis & Pacific Railroad, said Final Plat of Peony Place recorded on October 3, 2019, as Document Number 1927616108, in Cook County, Illinois.

as shown by the Annexed Plat which is a correct representation of said survey and subdivision.

I further certify that this Subdivision lies within the city limits or within 1.5 miles of the corporate limits of the Village of Orland Park, Illinois, which has adopted a Municipal Plan and is exercising special powers authorized by Article 11, Division 12 of the Illinois Municipal Code, as now and hereafter amended and that all regulations enacted by the Village of Orland Park relative to plats and subdivisions have been complied with in the preparation of this plat.

I further certify that iron pipes 1" (0.D.) X 24" will be set at all lot corners except where concrete monuments are indicated upon the completion of the final grading, and that the plat hereon drawn correctly represents said survey and subdivision.

I further certify that part of the subject property lies within Zone "X" (areas of minimal flooding) as defined by the Federal Emergency Management Agency's (FEMA) Flood Insurance Rate Map (FIRM) of Cook County and Incorporated Areas, Map Number 17031C0613J, map revised August 19, 2008.

I further hereby grant permission to a representative of the Village of Orland Park to record this plat. Said representative shall show properviolethication and provide this surveyor with a recorded copy of said plat.

Dimensions are given in feet and decimal parts thereof and all curve lengths shown are arc dimensions.

and seal at Mokena, Illinois, this <u>21st</u> day of <u>October</u> A.D., 2020

License expires on November. 30, 2020

'STEVEN J LAUB' STATE OF ILLINOIS 035-003160

DEVELOPMENT ST AVENUE RK, IL 60462

AVENUE 1 14439 1S<sup>-</sup> -AND PAR

PROJECT INFORMATION

roject No.: 18-0054 ield Date: 08-02-202

Design By: SJL Drawn By: SJL Checked By: SDS

THIS PROFESSIONAL SERVICE CONFORMS TO THE CURRENT ILLINOIS MINIMUM STANDARDS FOR A BOUNDARY SURVEY.